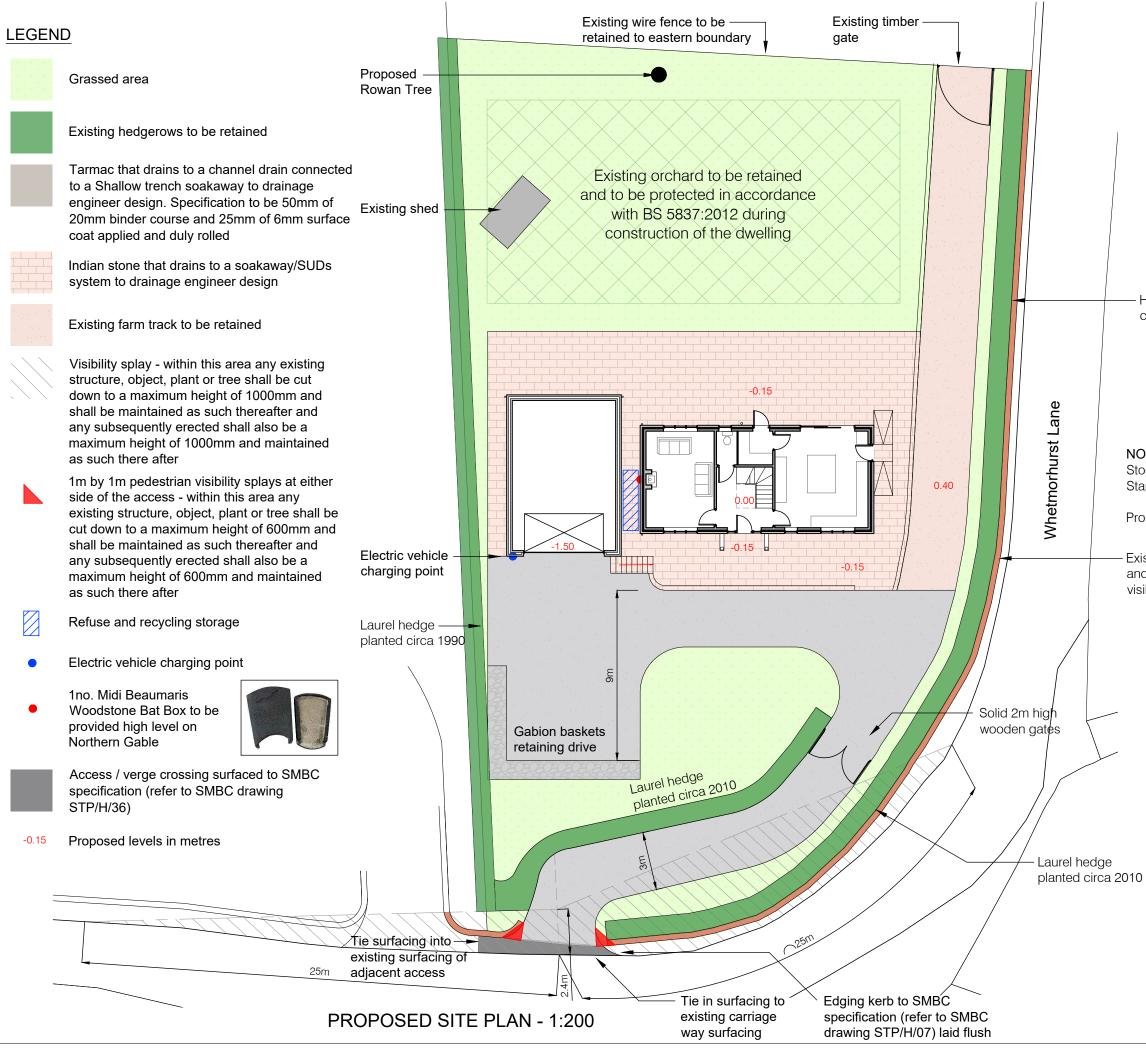






www.streetwise.net Licence No: 100047474 14:48:06 01/03/2024



NOTES:

 $\ensuremath{\mathsf{l}}$. do not scale from this drawing - use figured dimensions only

2. read in conjunction with all other consultants/specialists drawings and report any discrepancies before work commences

3. all setting out dimensions to be checked on site by contractor before work commences

4. these drawings are for General Arrangement only, and under no circumstances will the draughtsman be liable for errors that may occur during and after construction.

5. The copyright of this drawing is vested in Candid Architecture Ltd and must not be copied or reproduced without the consent of the company.

Holy hedge planted circa 1990



NOTE: Verge crossing from site edge to road to be as per Stockport Council's Vehicular Crossing Detail, drawing title: Standard Detail (Issue 13), ref: STP/H/36

Proposed drive to have a maximum gradient of 1:12

Existing dry stone wall to be retained and lowered where necessary to suit visibility splays

> Rev C - Scheme updated, levels added - 15.02.24 Rev B - In accordance with Highway Engineer comments - 15.11.22 Rev A - Additional tree added, bat box added and highway info updated - 01.08.22 a: 93 Parsonage Road, CANDID Stockport, Manchester, SK4 4JL e: ric@candidarchitecture.co.uk Architecture t: 07966 295 223 client Eileen and Peter Waterfall project Lower Cobden Edge Farm, 11 Whetmorhurst Lane, Mellor, SK6 5NZ drawing **Proposed Site Plan** scale date drawn RL SHOWN@A3 13.06.22 drawing no. revision RG226 / BR01 С

1. do not scale from this drawing - use figured dimensions only


NOTES:

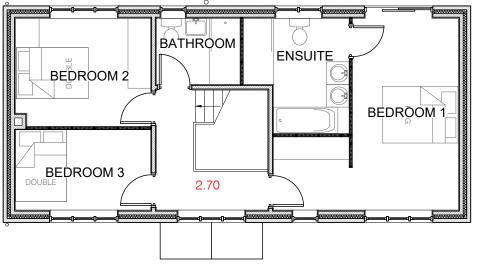
2. read in conjunction with all other consultants/specialists drawings and report any discrepancies before work commences

3. all setting out dimensions to be checked on site by contractor before work commences

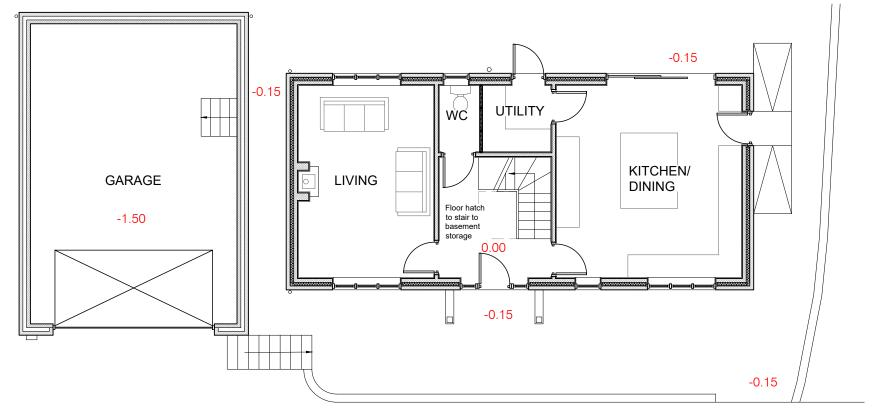
4. these drawings are for General Arrangement only, and under no circumstances will the draughtsman be liable for errors that may occur during and after construction.

5. The copyright of this drawing is vested in Candid Architecture Ltd and must not be copied or reproduced without the consent of the company.

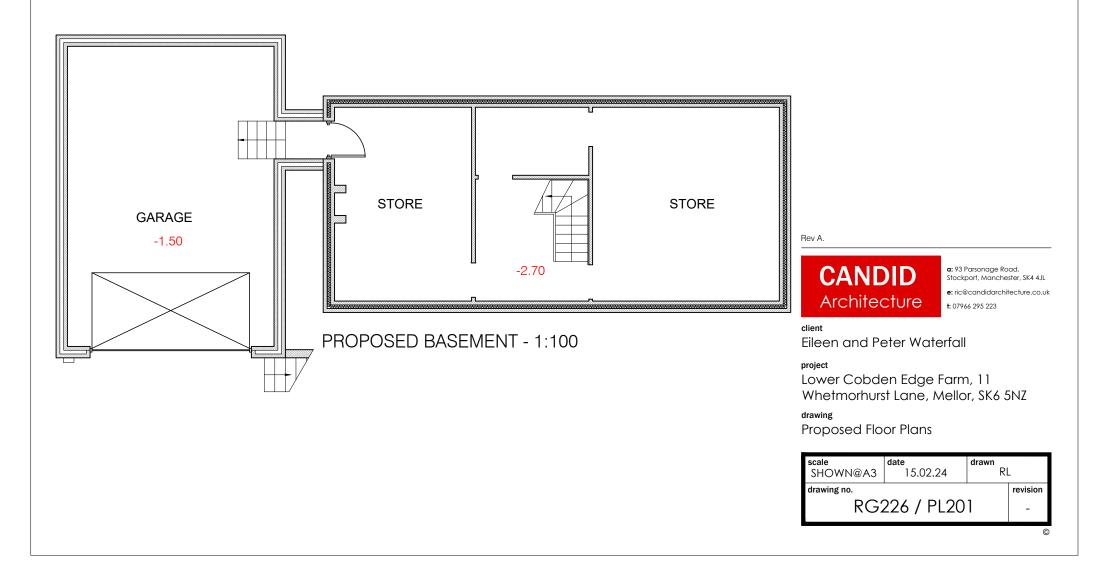




PROPOSED FIRST FLOOR - 1:100



PROPOSED GROUND FLOOR - 1:100





NOTES:

1. do not scale from this drawing - use figured dimensions only

2. read in conjunction with all other consultants/specialists drawings and report any discrepancies before work commences

3. all setting out dimensions to be checked on site by contractor before work commences

4. these drawings are for General Arrangement only, and under no circumstances will the draughtsman be liable for errors that may occur during and after construction.

5. The copyright of this drawing is vested in Candid Architecture Ltd and must not be copied or reproduced without the consent of the company.

NOTES

Materials to be as those approved by application DC/085436.

Red dashed line denotes approximate line of existing ground level prior to development as provided by contractor

Garage and dwelling positioned to suit ground levels and proposed drive gradient



CANDID Architecture		a: 93 Parsonage Road, Stockport, Manchester, SK4 4JL e: ric@candidarchitecture.co.uk t: 07966 295 223				
_{client} Eileen and Peter Waterfall						
project Lower Cobden Edge Farm, 11 Whetmorhurst Lane, Mellor, SK6 5NZ						
drawing Proposed Elevations						
scale SHOWN@A3	date 15.02.24	1	drawn RL			
drawing no. RG2	revision -					
				Ô		



NOTES:

1. do not scale from this drawing - use figured dimensions only

2. read in conjunction with all other consultants/specialists drawings and report any discrepancies before work commences

3. all setting out dimensions to be checked on site by contractor before work commences

4. these drawings are for General Arrangement only, and under no circumstances will the draughtsman be liable for errors that may occur during and after construction.

5. The copyright of this drawing is vested in Candid Architecture Ltd and must not be copied or reproduced without the consent of the company.



NOTES

Materials to be as those approved by application DC/085436.

Red dashed line denotes approximate line of existing ground level prior to development as provided by contractor

Garage and dwelling positioned to suit ground levels and proposed drive gradient

Blue dashed line denotes outline of previous approved elevations from application DC/075688

Rev A - Outline of previous approval added - 16.02.24

CANDID Architecture		a: 93 Parsonage Road, Stockport, Manchester, SK4 4JL e: ric@candidarchitecture.co.uk t: 07966 295 223				
_{client} Eileen and Peter Waterfall						
project Lower Cobden Edge Farm, 11 Whetmorhurst Lane, Mellor, SK6 5NZ						
drawing Proposed Elevations						
scale SHOWN@A3	date 15.02.2	4	drawn RL			
drawing no. RG226 / PL202				revision A		
				©		