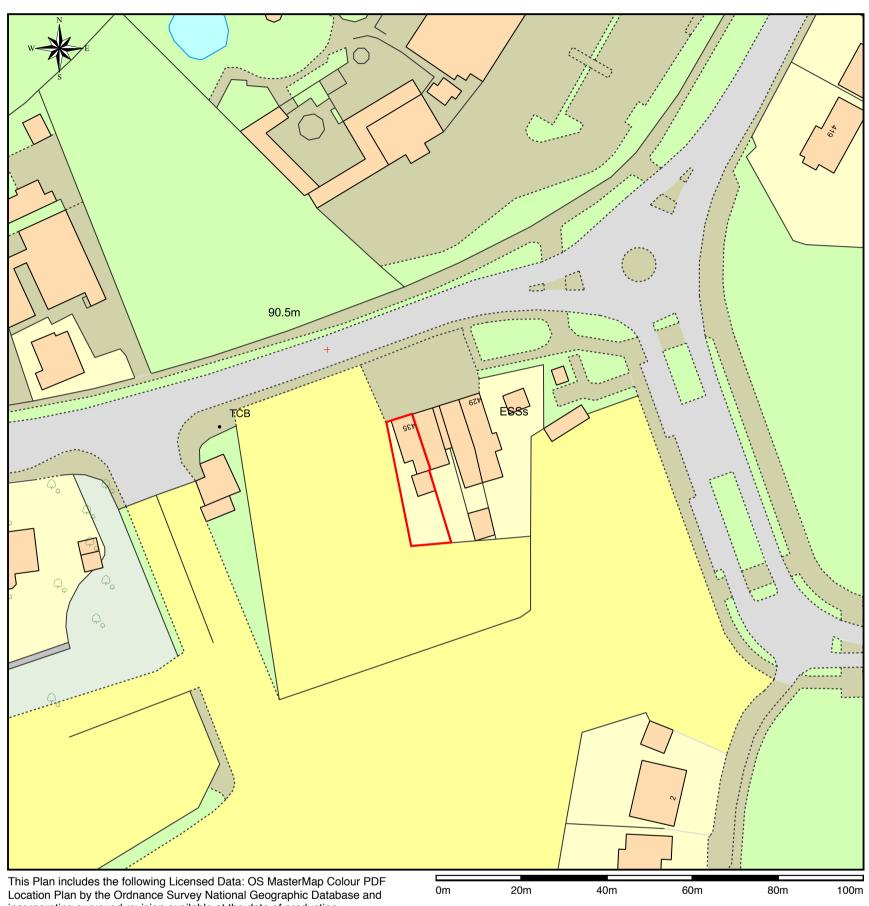
Location Plan of sk7 1qp

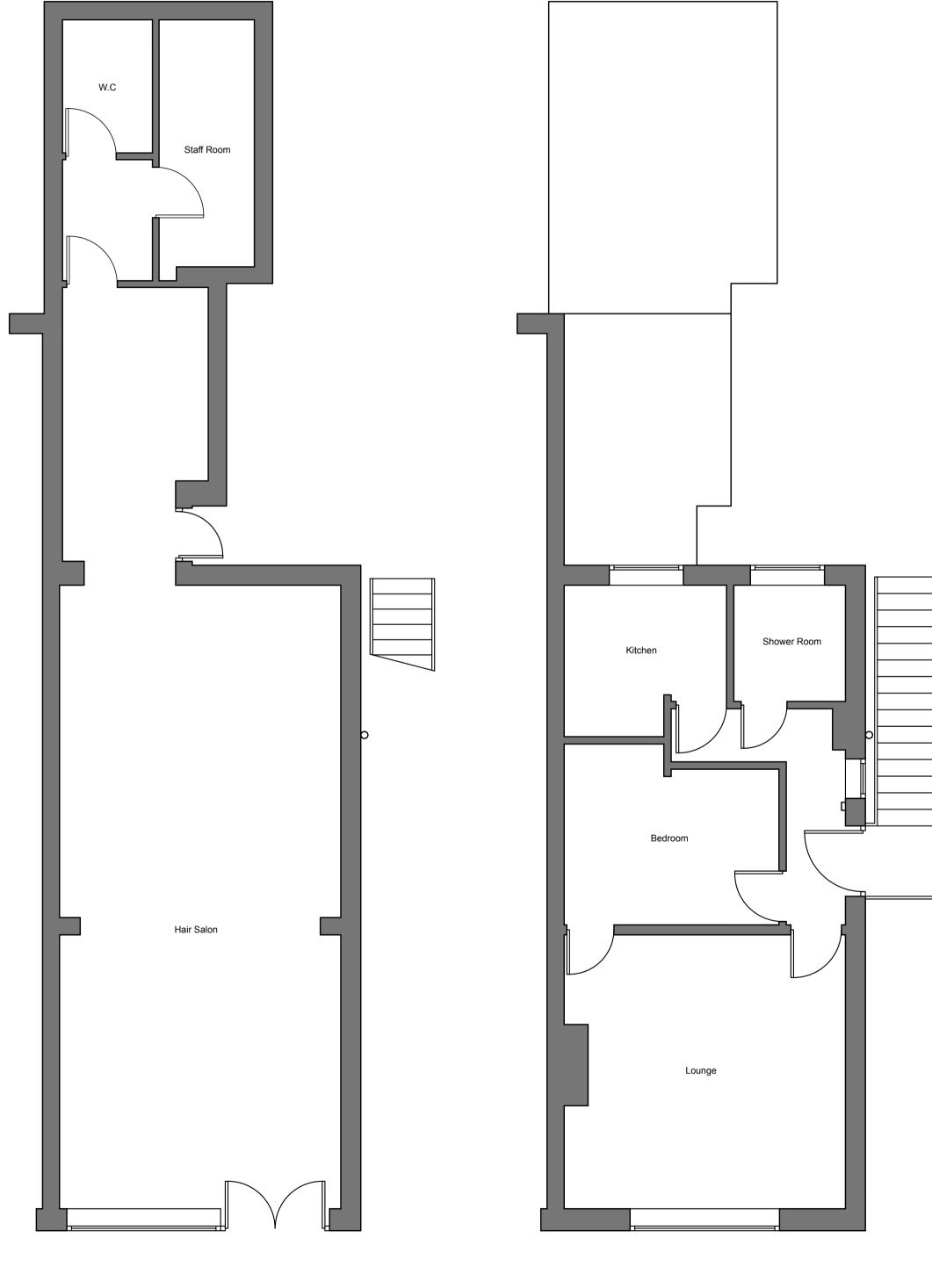


This Plan includes the following Licensed Data: OS MasterMap Colour PDF Location Plan by the Ordnance Survey National Geographic Database and incorporating surveyed revision available at the date of production. Reproduction in whole or in part is prohibited without the prior permission of Ordnance Survey. The representation of a road, track or path is no evidence of a right of way. The representation of features, as lines is no evidence of a property boundary. © Crown copyright and database rights, 2018. Ordnance Survey 0100031673

Scale: 1:1250, paper size: A4







Ground Floor Plan

First Floor Plan

LHG PROJECTS LTD

Architectural Design & Surveying

M: 07941 889 509

E: lhgprojects@gmail.com

Creations - 435 Chester Road, Woodford

Creations

DRAWING TITLE
Existing Floor Plans

05/09/18 SCALE 1:50 @ A1

DRAWING NUMBER 642.001 REVISION NO.



LHG PROJECTS LTD

Architectural Design & Surveying M: 07941 889 509

E: lhgprojects@gmail.com

Creations - 435 Chester Road, Woodford

Creations

DRAWING TITLE
Proposed Floor Plans

05/09/18 SCALE 1:50 @ A1

DRAWING NUMBER 642.002 REVISION NO.



Block Plan 1:200

LHG PROJECTS LTD
Architectural Design & Surveying
M: 07941 889 509
E: lhgprojects@gmail.com

PROJECT
435 Chester Road, Woodford

CLIENT Creations

DRAWING NUMBER 645.000

Block & Location Plan

26/09/18



Ground Floor Plan Proposed



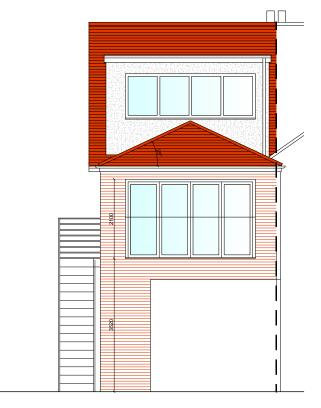
Ground Floor Plan Existing



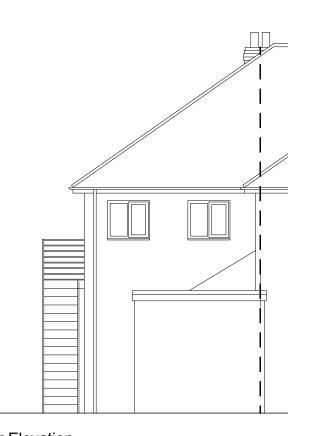
Side Elevation



Side Elevation



Rear Elevation



Rear Elevation

LHG PROJECTS LTD Architectural Design & Surveying

PROJECT
Creations - 435 Chester Road, Woodford

Creations

DRAWING TITLE
Existing & Proposed Elevations

^{DATE} 26/07/23

DRAWING NUMBER 642.003