



461, Buxton Road, Great Moor, Stockport, SK2 7HE



Site Plan shows area bounded by: 391217.97, 387712.89 391417.97, 387912.89 (at a scale of 1:1250), OSGridRef: SJ91318781. The representation of a road, track or path is no evidence of a right of way. The representation of features as lines is no evidence of a property boundary.

Produced on 30th Jun 2020 from the Ordnance Survey National Geographic Database and incorporating surveyed revision available at this date. Reproduction in whole or part is prohibited without the prior permission of Ordnance Survey. Crown copyright 2020. Supplied by www.buyaplan.co.uk a licensed Ordnance Survey partner (100053143). Unique plan reference: #00529206-B204EC

Ordnance Survey and the OS Symbol are registered trademarks of Ordnance Survey, the national mapping agency of Great Britain. Buy A Plan logo, pdf design and the www.buyaplan.co.uk website are Copyright @ Pass Inc Ltd 2020



REAR ELEVATION



693 Attercliffe Road, Sheffield S9 3RE, United Kingdom Tel: 0114 2426661 This drawing is the property of Express Catering Equipment. It must not be copied or duplicated, wholly or in part, without written permission.

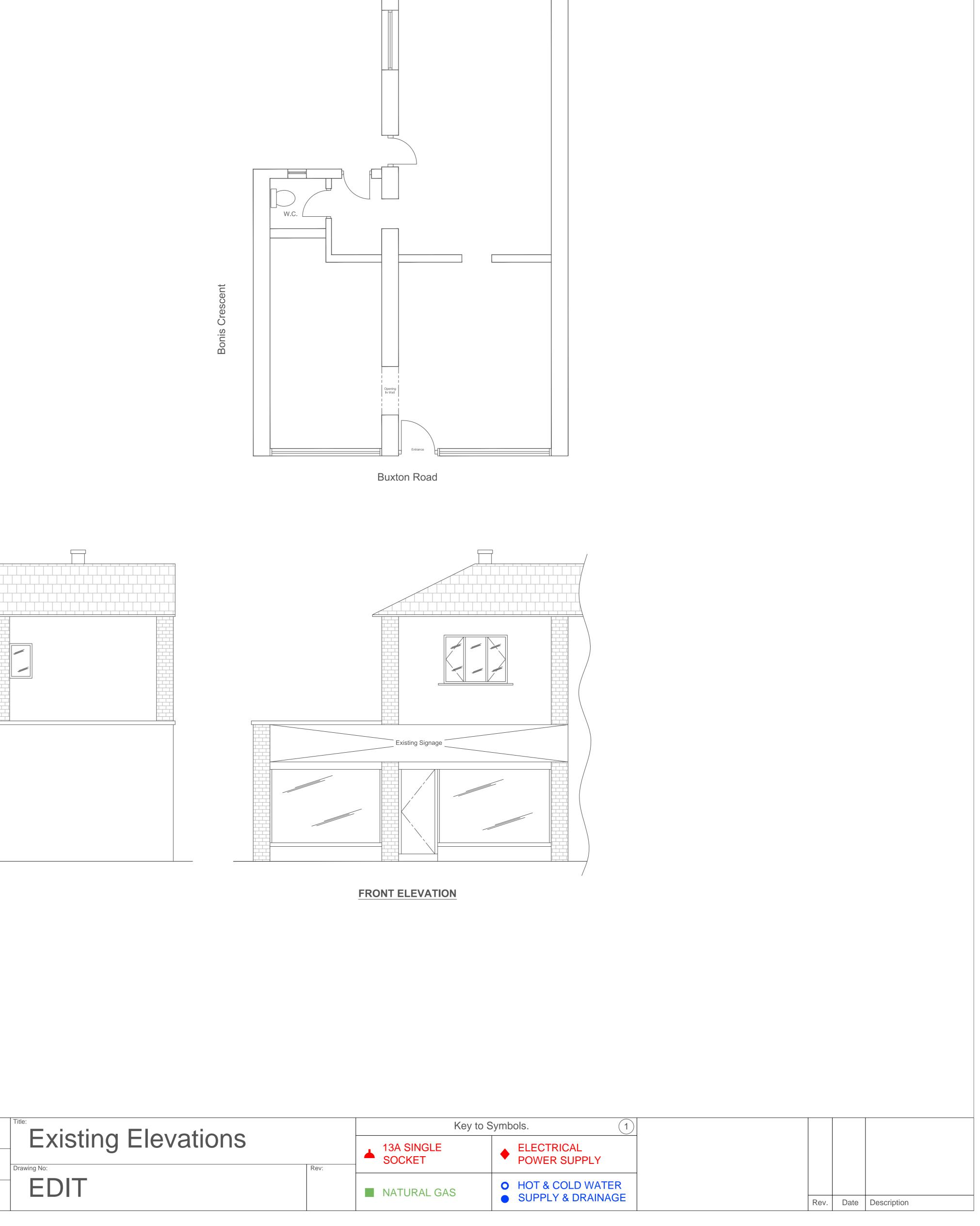
C COPYRIGHT

	Drawn: S.W.
	Date: 7/7/2020
, HE	Scale: 1:50 @ AO

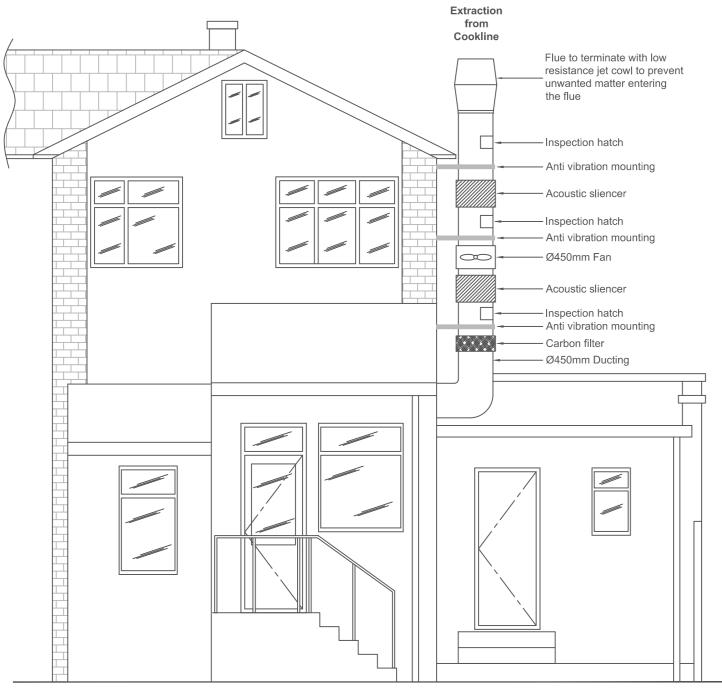
<u>N.B.</u> Dimensions to be checked on site and not scaled from this drawing. Services specified are for guidance & only for equipment specified. IF IN DOUBT ASK.

461 Buxton Road, Stockport, SK2 7F

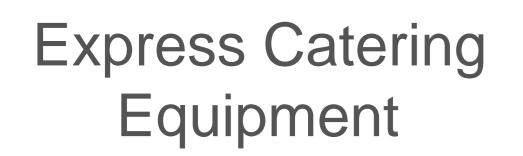






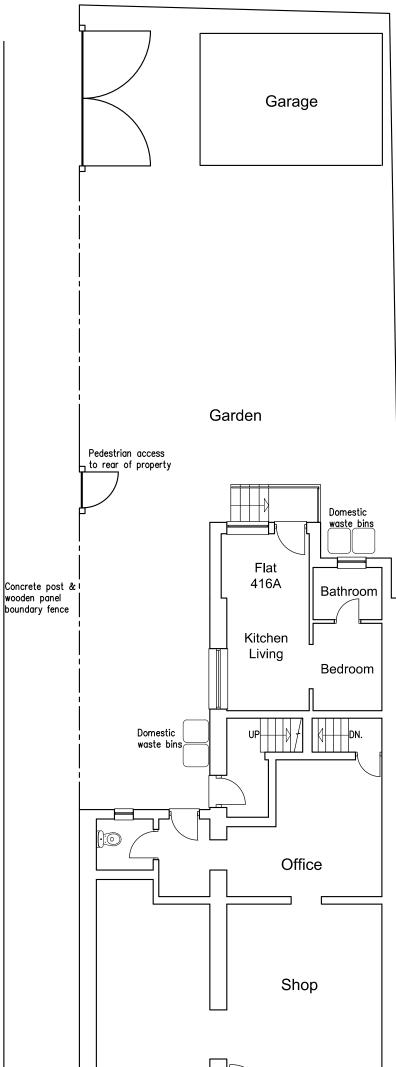


REAR ELEVATION

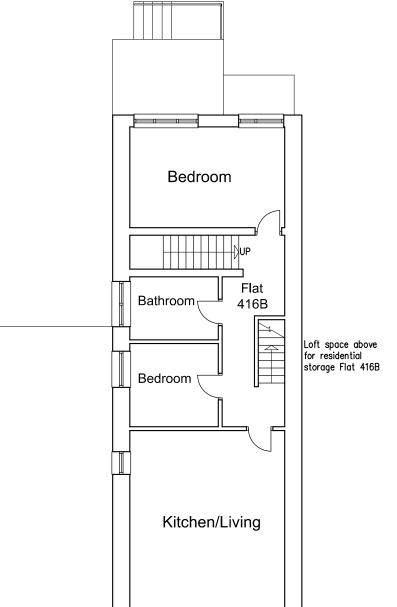


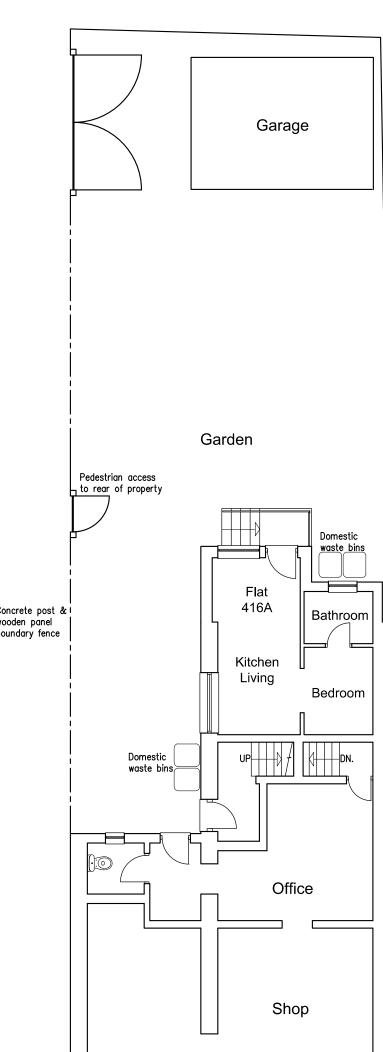
693 Attercliffe Road, Sheffield S9 3RE, United Kingdom Tel: 0114 2426661 This drawing is the property of Express Catering Equipment. It must not be copied or duplicated, wholly or in part, without written permission.

1			
AL UPPLY			
LD WATER	A		1st Floor layout added. Site plan added. Garage position shown.
DRAINAGE	Rev.	Date	Description



Bonis Cresent

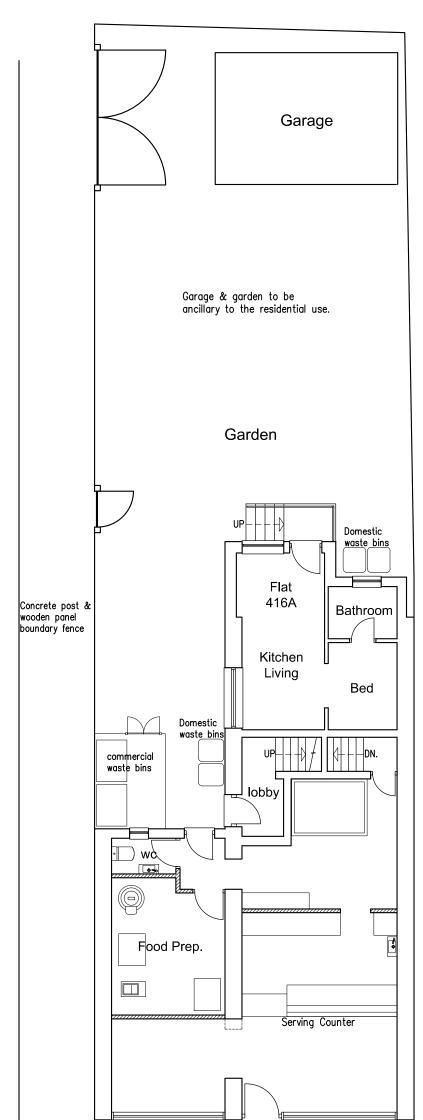


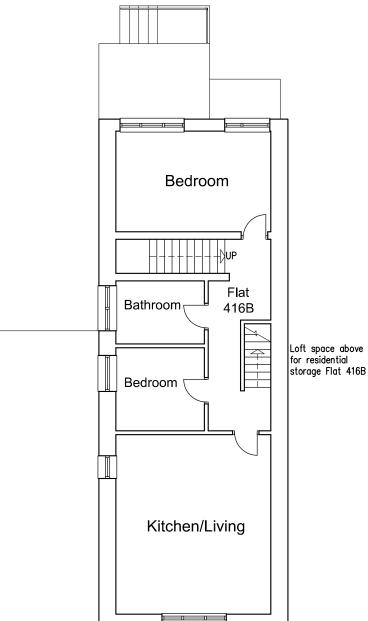




Buxton Road

461 Buxton Road, Great Moor. Existing Plans. Scale 1:100 @ A3 - Plans revised 03/11/20







Buxton Road

461 Buxton Road, Great Moor. Proposed Plans. Scale 1:100 @ A3 - Plans Revised 03/11/20