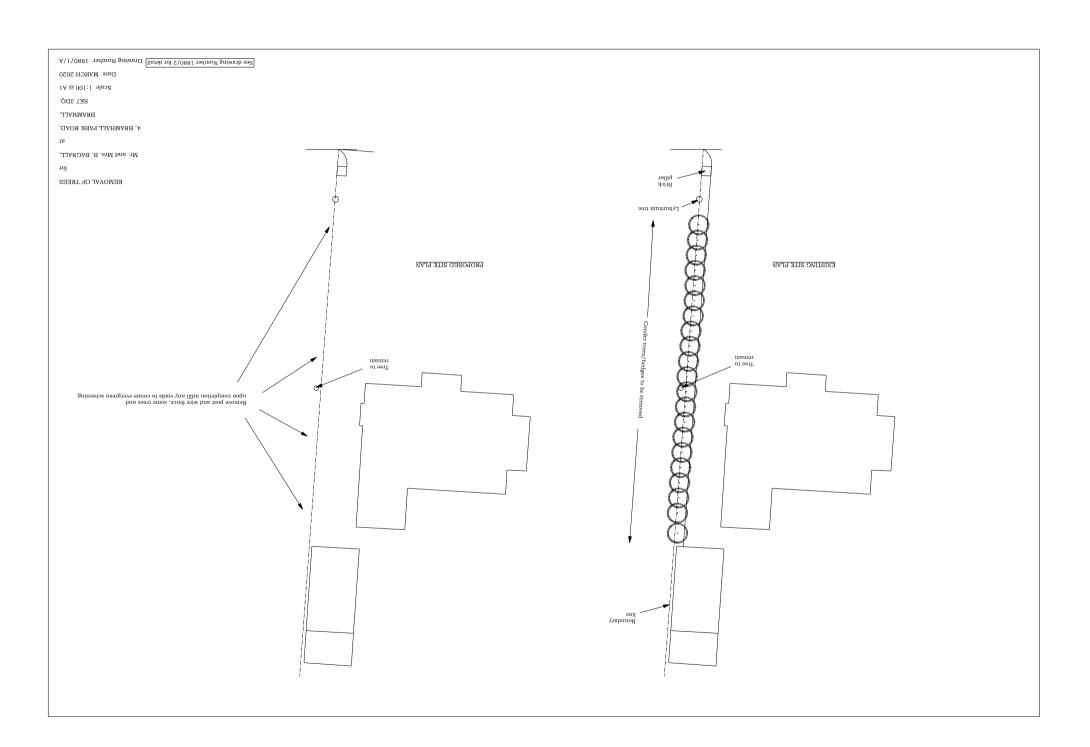




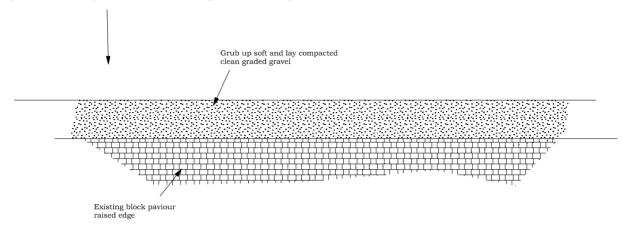
## LOCATION PLAN FOR

4, BRAMHALL PARK ROAD, BRAMHALL.

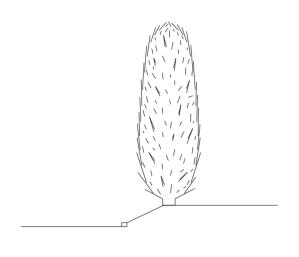
SCALE 1:1250



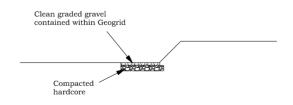
Remove post and wire fence, some trees and upon completion infill any voids to create evergreen screening



## PLAN OF PROPOSED BOUNDARY



## EXISTING CROSS SECTION



## PROPOSED CROSS SECTION

REMOVAL OF TREES & ADDITIONAL HARDSTANDING

at

4, BRAMHALL PARK ROAD, BRAMHALL, STOCKPORT

SCALE 1:50 @ A3

MARCH 2020

DRAWING 1880/2/A